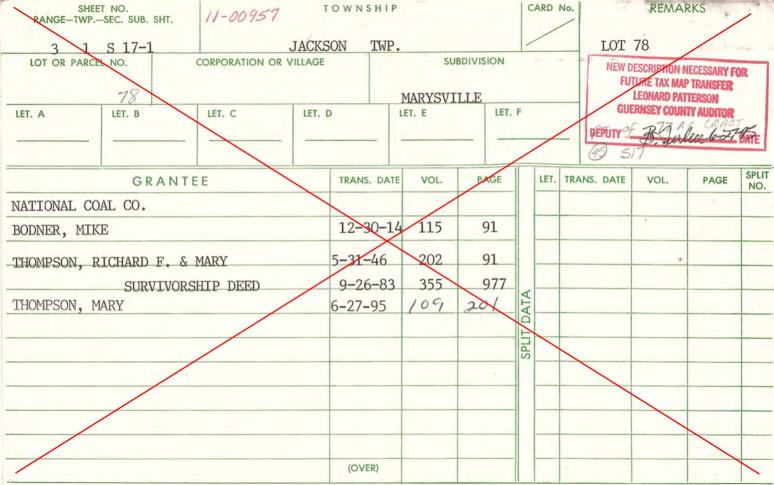

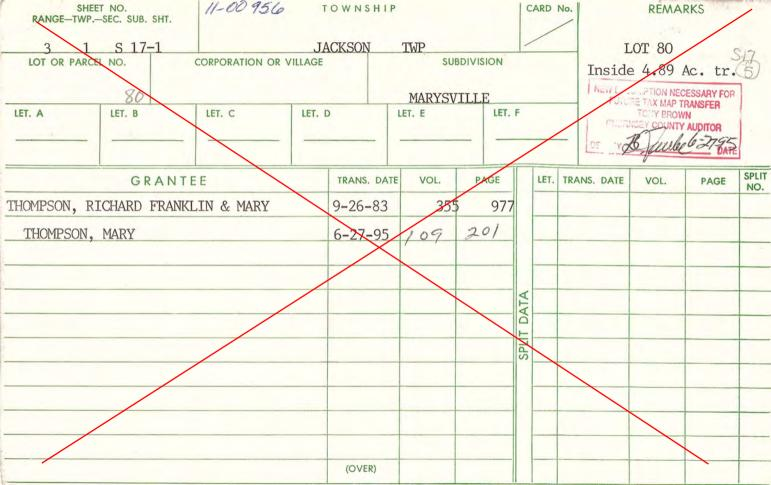
SHEET NO. RANGE—TWP.—SEC. SUB. SHT.		11-00957 TOWNSHIP				. 0	ARD	No.	REMARKS				
3 1 S 17-1			Ρ,	THOMPSON LN				LOT 76 ¹					
LOT OR PARCEL NO.		CORPORATION OR VILLAGE				B 76.5, 78,, 78.5 & 80 % .77AC ARYSVILLE SEE ATTACH			D CARDS	ON DESCRIPTION NECESSARY FOR FUTURE TAX MAP TRANSFER LEONISO PATTERSON CHIEBRASY COUNTY AUDITOR			
2.187 N/S	LET. B	LET. C	LET. C LET. D LET. E			LET. F				DEPUTY Breakerle J. STATE			
									45)51	7 SPILK	ER 1985		
GRANTEE				TRANS. DA	TE VOL.	PAGE		LET.	TRANS. DATE	VOL.	PAGE	SPLIT NO,	
NATIONAL (COAL CO.												
BODNER, MIKE				12-30-1	4 115	91			-		20		
THOMPSON, RICHARD F. & MARY				5-31-4	6 202	91						-	
SRUVIVORSHIP DEED				9-26-8	355	977	-	_					
THOMPSON, MARY			6-27-95	109	201	DATA			70	NO.			
							F						
							SPLIT			174	(eff)		
-													
free to											_		
	-											1	
		100		(OVER)							71.6	4	







SHEET RANGE—TWP.—3	T NO. -SEC. SUB. SHT. 517-/		TOWNS		P	CARD N	1 100	REMAR	334			
LOT OR PARCEL		CORPORATION OR		-	SUBDIVIS:ON		NEW DESCRIPTION NECESSARY OR FU RE TAX MAP TRANSFER LEDNARD PATTINGON GUERNSEY COUNTY AUDITOR					
LET. A	LET. B	LET. C	LET. D	LET. E	LET.	. F DEPU	26-2790 ARDS 1	1981 E 78 MARYSVILLE				
BODNER,	GRANTE COAL CO. MIKE N. RICHARD IVORSHIP DI			146 202	91	LET.	TRANS. DATE	VOL.	PAGE	SPLIT NO.		
THOMPSON,		EED	8-27	255	5 977	DATA		,				
						SPLIT						
			(OVE	(/ER)								
			,				1					

