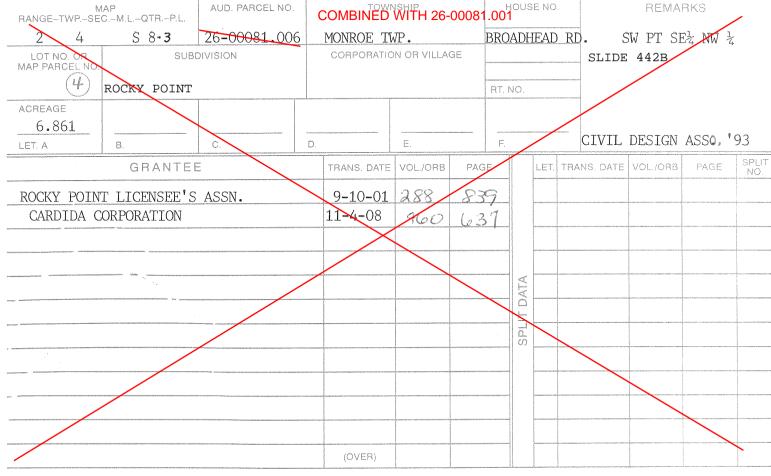
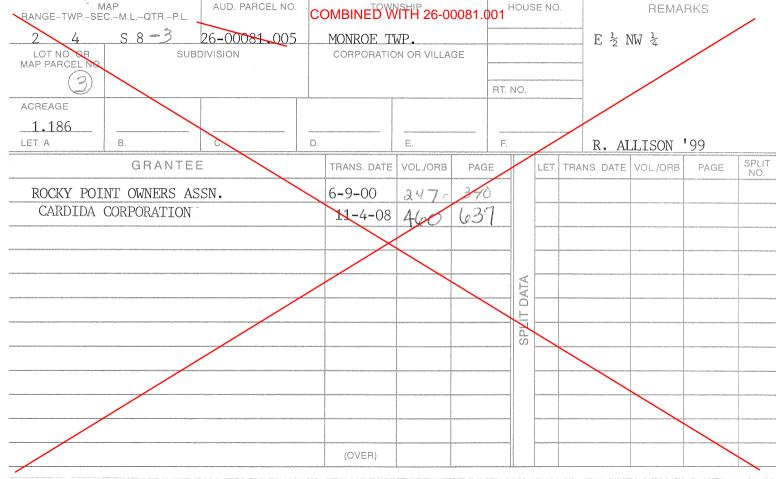
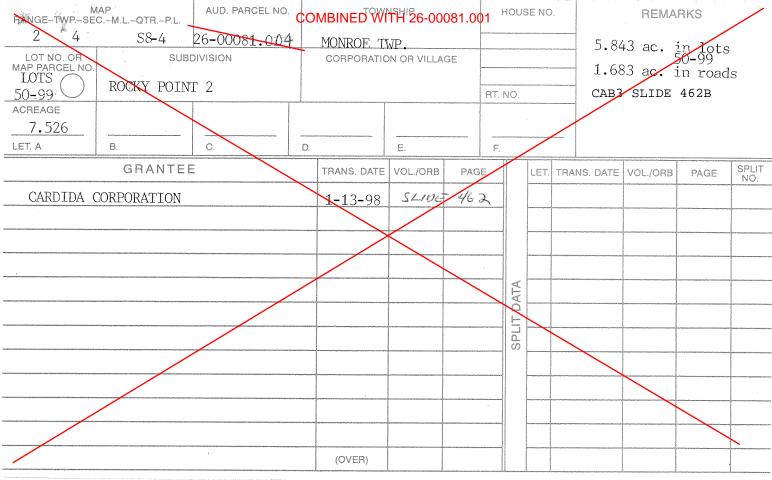
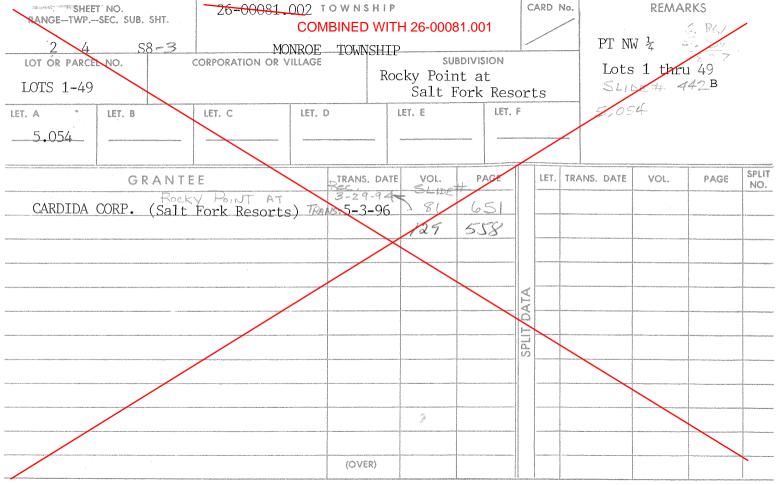
LOT OR PARCEL NO.	26-00081.001	OWNSHIP ROE TWP. 48, 26-00081.99	(su	75802 COATS R KIM1 SDM SION		ARD	No. 75842 7 75872 75886 E1 NEW DESI	TST22 NW175 CRIPTION N E TAX MAP	PG ARKS ARKS ARKS ARKS ARKS ARKS ARKS ARKS	TREA TEMP
LET. A90.000 XXXXXX 71.801 LET. B 379.4711 18.199	V/S <sup>LET. C</sup> LET.	. D	LET. E		1NE )0 +	10'0 PLIT	7582 SCAT-	KKee RD D	4 AUDITOR 6 - 76 9 8-2.3	
GRANTE	E	TRANS. DATE	VOL.	PAGE		LET.	CIVIL D TRANS. DATE	ESIGN 2	2011 PAGE	SPLIT
HUNNELL, HARVEY & HAZEL		5-9-44	188	473		A	1-25-93	55	1006	15
LATTEA, JEANOUS & MILDRED		6-21-76	318	520						
LATTEA, JEANOUS		2-27-97	149	267						
CARDIDA_CORP.		2-27-97	149	271	-					
ROCKY FORK RANCH LLC		3-21-2013	501	415	DATA					
		-3			PLIT				-	
					SPI					
								-		
							····			
	SEE AT	таснер а	PARCELS							




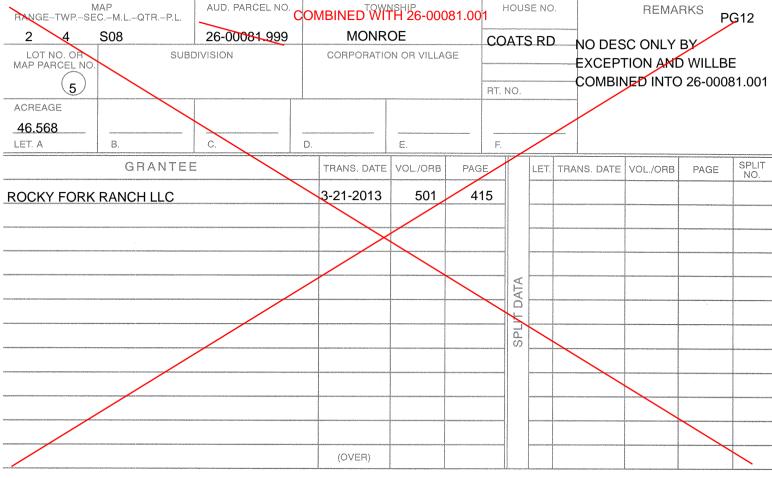






communication (2009) Manual Control of Contr





SHEET NO. RANGE_T SEC. SUB. SHT. 26-00148 T O W N S H I P COMBINED WITH 26-00081.001						10. - FOR BE	REMA ST RICT	70/2	sistententi SZ	
2 4 S8 M	MONROE TWP. BROA				ÍEAD	DRD Pt.S	E.ł	376-7	75	
LOT OR PARCEL NO. CORPORATION OR VILLAGE	SUBDIVISION					Combi	Combined:40.00 40.00			
LET. A 253.274 M/S <sup>B</sup> LET. C LET. <u>xxxxxxxxx</u> 241.252	D	LET. E	LET.	F		_ 1988 Co		173.314 82.09 255.404		
GRANTEE	TRANS. DAT	E VOL.	PAGE		LET.	TRANS. DATE	VOL.	PAGE	SPI   NC	
KAHN, HARRY					Α	4-6-2011	477	1590	19	
SALT FORK CAMPGROUNDS, INC.	5-9-9-53	301	859					-	_	
Campgrounds Consultants		344	12							
Cardinal Federal Sv. Bank Buckett Hill at SF Inc	5-19-8	6367	450	ATA						
Buckett Hill at SF Inc	5-23-8	\$6367	558				* .			
CARDIDA CORP.	5-3-88	376	759	SPL						
			-							
	(OVER)							+	$\overline{}$	

